

C-4187-0075

February 2023

# **University of Pittsburgh Arena & Sports Performance Complex**

3719 Terrace Street City of Pittsburgh Allegheny County, PA

#### PREPARED FOR

University of Pittsburgh Facilities Management 3400 Forbes Avenue, Suite 5 Pittsburgh, PA 15213

#### SUBMITTED BY

Nika Finkelsteyn, E.I.T.
The Gateway Engineers, Inc.
100 McMorris Road
Pittsburgh, PA 15205
412.921.4030 PHONE
412.921.9960 FAX
www.gatewayengineers.com
nfinkelsteyn@gatewayengineers.com





A FULL-SERVICE CIVIL ENGINEERING FIRM

#### **EXHIBITS**

EXHIBIT A.	Sewage Facilities Planning Module – Component 3 –
	Sewage Collection and Treatment Facilities

EXHIBIT B. Sewage Facilities Planning Module – Component 3 – Sewage Collection and Treatment Facilities – ALCOSAN Approval

EXHIBIT C. PWSA Water and Sewer Availability Letter

EXHIBIT D. Project Narrative

EXHIBIT E. USGS Site Location Map

EXHIBIT F. Sewage Flow Calculations

EXHIBIT G. Flow Calculations (Signed and Sealed)

EXHIBIT H. Alternatives Analysis

EXHIBIT I. Sewage Facilities Planning Module – Component 4A – Municipal Planning Agency Review

EXHIBIT J. Sewage Facilities Planning Module – Component 4C – County or Joint Health Department Review

EXHIBIT K. Pennsylvania Natural Diversity Inventory (PNDI) Receipt

EXHIBIT L. Plot Plan

#### EXHIBIT A.

Sewage Facilities Planning Module – Component 3 – Sewage Collection and Treatment Facilities

DEPARTMENT OF ENVIRONMENTAL

COMMONWEALTH OF PENNSYLVANIA
DEPARTMENT OF ENVIRONMENTAL PROTECTION
<b>BUREAU OF POINT AND NON-POINT SOURCE MANAGEMENT</b>

Code No.	
Code No.	6

#### **SEWAGE FACILITIES PLANNING MODULE**

#### **Component 3. Sewage Collection and Treatment Facilities**

(Return completed module package to appropriate municipality)

DEP USE ONLY							
DEP CODE #	CLIENT ID#	SITE ID#	APS ID#	AUTH ID#			

This planning module component is used to fulfill the planning requirements of Act 537 for the following types of projects: (1) a subdivision to be served by sewage collection, conveyance or treatment facilities, (2) a tap-in to an existing collection system with flows on a lot of 2 EDU's or more, or (3) the construction of, or modification to, wastewater collection, conveyance or treatment facilities that will require DEP to issue or modify a Clean Streams Law permit. Planning for any project that will require DEP to issue or modify a permit cannot be processed by a delegated agency. Delegated agencies must send their projects to DEP for final planning approval.

This component, along with any other documents specified in the cover letter, must be completed and submitted to the municipality with jurisdiction over the project site for review and approval. All required documentation must be attached for the Sewage Facilities Planning Module to be complete. Refer to the instructions for help in completing this component.

REVIEW FEES: Amendments to the Sewage Facilities Act established fees to be paid by the developer for review of planning modules for land development. These fees may vary depending on the approving agency for the project (DEP or delegated local agency). Please see section R and the instructions for more information on these fees.

NOTE: All projects must complete Sections A through I, and Sections O through R. Complete Sections J, K, L, M and/or N if applicable or marked 图.

#### A. PROJECT INFORMATION (See Section A of instructions)

- 1. Project Name Arena & Sports Performance Complex
- 2. Brief Project Description Development involves the construction of a new six-story Arena and three-story Sports Performance Center; the two buildings will be called the Arena & Sports Performance Complex (ASPC).

B. CLIENT (MUNICIPALITY) INFORM	MATION (See	Section B of in	structions	s)		
Municipality Name	County		City	Вс	oro	Twp
City of Pittsburgh, 4th Ward	Allegheny		$\boxtimes$			
Municipality Contact Individual - Last Name	First Name		MI	Suffix	Title	
Prendergast	Kyla				Senior Env Planner	vironmental
Additional Individual Last Name	First Name	8	MI	Suffix	Title	
Municipality Mailing Address Line 1		Mailing Addres	ss Line 2			
Department of City Planning		200 Ross Stre	et, 4th Flo	or		
Address Last Line City		S	tate	ZIP+4		
Pittsburgh		P	Α	15219		
Area Code + Phone + Ext.	FAX (optional	l)	Email	(optional)		
412-255-2516			kyla.pr	endergast@	pittsburgh	pa.gov

C. SITE INFORMATION (See	Section C of instructions	)					
Site (Land Development or Project) Name							
Arena & Sports Performance Complex							
Site Location Line 1		Site Locatio	n Line 2				
3719 Terrace St	01-1-	715	2.4	Latituda	Longitudo		
Site Location Last Line City	State PA		2+4 261	Latitude 40.444719	Longitude -79.961717		
Pittsburgh  Detailed Written Directions to Site From							
Detailed Written Directions to Site From downtown Pittsburgh, head East on Seventh Ave. Keep right at the fork, follow signs for I-579 N/PA-380 E/PPG Arena/Bigelow Blvd. Keep left at the fork, follow signs for I-579 N/PA-380 E/Veterans							
Bridge/Bigelow Blvd and merge onto Bigelow Blvd. Stay on Bigelow Blvd for 1.8 miles. Turn right onto Herron Ave.							
Continue on Robinson St Ext. Drive to		aight onto Ro	binson St.	Ext. Turn left onto A	llequippa St.		
Turn right onto Darragh St. Turn left of	nto Terrace St.						
Description of Site							
Site Contact (Developer/Owner)							
Last Name	First Name	MI	Suffix	Phone	Ext.		
Barnett	Mark			412-439-4993			
Site Contact Title		Site Contact F	irm (if non	e, leave blank)			
	!	University of I	Pittsburgh,	Facilities Manageme	ent		
FAX		Email					
		mab597@pitt	.edu				
Mailing Address Line 1		Mailing Addre	ess Line 2				
3400 Forbes Avenue #5							
Mailing Address Last Line City	,	State	ZIP-	+4			
Pittsburgh PA 15213							
D. PROJECT CONSULTANT INFORMATION (See Section D of instructions)							
Last Name	First N	ame		MI	Suffix		
Donnelly	Sean			M	P.E		
Title		Iting Firm Nar					
Project Manager		ateway Engin					
Mailing Address Line 1		Mailing Addre	ess Line 2				
100 McMorris Rd	01-1-	710.	4	Country			
Address Last Line – City	State	ZIP+		Country			
Pittsburgh	PA Area Code + Phone		05-9401	USA Area Code +	FAY		
	412-921-4030	Ext. 146		412-921-996			
E. AVAILABILITY OF DRINK							
The project will be provided w		ne following s	source: (Cr	теск арргоргіате вох	3)		
Individual wells or cisterns.							
A proposed public water supply.							
An existing public water s							
If existing public water documentation from the v					iny and attach		
Name of water company	Pittsburgh Water and S	ewer Authorit	ty (PWSA)				
F. PROJECT NARRATIVE (See Section F of instructions)							

The applicant may choose to include additional information beyond that required by Section F of the instructions.

 $<sup>{\</sup>color{orange} igseleft}$  A narrative has been prepared as described in Section F of the instructions and is attached.

	G.	PROPOSED	<b>WASTEWATER DISPOSAL</b>	FACILITIES	(See Section G of instruction
--	----	----------	----------------------------	------------	-------------------------------

Check all boxes that apply, and provide information on collection, conveyance and treatment facilities and EDU's served. This information will be used to determine consistency with Chapter 93 (relating to wastewater treatment requirements).

requ	irem	ents).		
1.	CC	LLECTION SYSTEM		
	a.	Check appropriate box	concerning collection system	
		New collection system	☐ Pump Station	☐ Force Main
		Grinder pump(s)		☐ Expansion of existing facility
	Cle	ean Streams Law Permit N	lumber	_
	b.	Answer questions belo	w on collection system	
		Number of EDU's and	proposed connections to be served by collect	ion system. EDU's 194
		Connections 1		
		Name of:		
		•	onveyance system <u>Terrace Street - 15" PVC C</u>	
			Water and Sewer Authority nongahela River Interceptor	
			moriganida i ii o i iii o o o o o o	
2.	W	ASTEWATER TREATME	NT FACILITY	
	ED pro	U's served. This informa ovisions), 92 (relating to	and provide information on collection, conve tion will be used to determine consistency wit national Pollution Discharge Elimination S to water quality standards).	th Chapter(s) 91 (relating to general
	a.	Check appropriate box a	nd provide requested information concerning	the treatment facility
		☐ New facility	Existing facility 🔲 Upgrade of existing facilit	ty
		Name of existing facility	ALCOSAN	
		NPDES Permit Number	for existing facility 25984	
			mit Number	
			oint for a new facility. Latitude L	
	b.	The following certification permitee or their represe	n statement must be completed and signed landsive.	by the wastewater treatment facility
		(Name from above) se adversely affecting the	entative of the permittee, I confirm that the <u>AL</u> wage treatment facilities can accept sewag facility's ability to achieve all applicable te on I) and conditions contained in the NPDES p	ge flows from this project without chnology and water quality based
		Name of Permittee Ager	cy, Authority, Municipality ALCOSAN	
		Name of Responsible A	gent Steven Bristol	
		Agent Signature	para Date	2/13/2023
		(Also see Section I. 4.)		,

#### G. PROPOSED WASTEWATER DISPOSAL FACILITIES (Continued)

#### PLOT PLAN

The following information is to be submitted on a plot plan of the proposed subdivision.

- a. Existing and proposed buildings.
- b. Lot lines and lot sizes.
- c. Adjacent lots.
- d. Remainder of tract.
- Existing and proposed sewerage facilities. Plot location of discharge point, land application field, spray field, COLDS, or LVCOLDS if a new facility is proposed.
- f. Show tap-in or extension to the point of connection to existing collection system (if applicable).
- g. Existing and proposed water supplies and surface water (wells, springs, ponds, streams, etc.)
- h. Existing and proposed rights-of-way.
- Existing and proposed buildings, streets, roadways, access roads, etc.

- Any designated recreational or open space area.
- Wetlands from National Wetland Inventory Mapping and USGS Hydric Soils Mapping.
- Flood plains or Flood prone areas, floodways, (Federal Flood Insurance Mapping)
- m. Prime Agricultural Land.
- Any other facilities (pipelines, power lines, etc.)
- o. Orientation to north.
- Locations of all site testing activities (soil profile test pits, slope measurements, permeability test sites, background sampling, etc. (if applicable).
- q. Soils types and boundaries when a land based system is proposed.
- r. Topographic lines with elevations when a land based system is proposed

4.	WETLAND PROTECTION						
		YES	NO				
	a.		$\boxtimes$	Are there wetlands in the project area? If yes, ensure these areas appear on the plot plan as shown in the mapping or through on-site delineation.			
	b. Are there any construction activities (encroachments, or obstructions) proposed in, along, through the wetlands? If yes, Identify any proposed encroachments on wetlands and ident whether a General Permit or a full encroachment permit will be required. If a full permit required, address time and cost impacts on the project. Note that wetland encroachment should be avoided where feasible. Also note that a feasible alternative MUST BE SELECTE to an identified encroachment on an exceptional value wetland as defined in Chapter 10 Identify any project impacts on streams classified as HQ or EV and address impacts of the permitting requirements of said encroachments on the project.						
5. PRIME AGRICULTURAL LAND PROTECTION							
	YE	s N	10				
			$\boxtimes$	Will the project involve the disturbance of prime agricultural lands?			
	If yes, coordinate with local officials to resolve any conflicts with the local prime agricultural protection program. The project must be consistent with such municipal programs before sewage facilities planning module package may be submitted to DEP.						
				If no, prime agricultural land protection is not a factor to this project.			
				Have prime agricultural land protection issues been settled?			
6.	HIS	STORI	C PRI	ESERVATION ACT			
	ΥE	s N	10				
			$\boxtimes$	Sufficient documentation is attached to confirm that this project is consistent with DEP Technical Guidance 012-0700-001 <i>Implementation of the PA State History Code</i> (available online at the DEP website at <a href="https://www.dep.state.pa.us">www.dep.state.pa.us</a> , select "subject" then select "technical			

quidance"). As a minimum this includes copies of the completed Cultural Resources Notice

(CRN), a return receipt for its submission to the PHMC and the PHMC review letter.

#### 7. PROTECTION OF RARE, ENDANGERED OR THREATENED SPECIES Check one: The "Pennsylvania Natural Diversity Inventory (PNDI) Project Environmental Review Receipt" resulting from M my search of the PNDI database and all supporting documentation from jurisdictional agencies (when necessary) is/are attached. A completed "Pennsylvania Natural Diversity Inventory (PNDI) Project Planning & Environmental Review Form." (PNDI Form) available at www.naturalheritage.state.pa.us, and all required supporting documentation is attached. I request DEP staff to complete the required PNDI search for my project. I realize that my planning module will be considered incomplete upon submission to the Department and that the DEP review will not begin, and that processing of my planning module will be delayed, until a "PNDI Project Environmental Review Receipt" and all supporting documentation from jurisdictional agencies (when necessary) is/are received by DEP. Applicant or Consultant Initials ALTERNATIVE SEWAGE FACILITIES ANALYSIS (See Section H of instructions) H. An alternative sewage facilities analysis has been prepared as described in Section H of the attached instructions and is attached to this component. The applicant may choose to include additional information beyond that required by Section H of the attached instructions. COMPLIANCE WITH WATER QUALITY STANDARDS AND EFFLUENT LIMITATIONS (See I. Section I of instructions) (Check and complete all that apply.) 1. Waters designated for Special Protection The proposed project will result in a new or increased discharge into special protection waters as identified in Title 25, Pennsylvania Code, Chapter 93. The Social or Economic Justification (SEJ) required by Section 93.4c. is attached. Pennsylvania Waters Designated As Impaired 2. The proposed project will result in a new or increased discharge of a pollutant into waters that DEP has identified as being impaired by that pollutant. A pre-planning meeting was held with the appropriate DEP regional office staff to discuss water quality based discharge limitations. **Interstate and International Waters** 3. The proposed project will result in a new or increased discharge into interstate or international waters. A pre-planning meeting was held with the appropriate DEP regional office staff to discuss effluent limitations necessary to meet the requirements of the interstate or international compact. **Tributaries To The Chesapeake Bay** 4 The proposed project result in a new or increased discharge of sewage into a tributary to the Chesapeake Bay. This proposal for a new sewage treatment facility or new flows to an existing facility includes total nitrogen and total phosphorus in the following amounts: \_\_\_\_\_ pounds of TN per year, pounds of TP per year. Based on the process design and effluent limits, the total nitrogen treatment capacity of the wastewater treatment facility is \_\_\_\_\_ pounds per year and the total phosphorus capacity is \_\_\_\_\_ pounds per year as determined by the wastewater treatment facility permitee. The permitee has determined that the additional TN and TP to be contributed by this project (as modified by credits and/or offsets to be provided) will not cause the discharge to exceed the annual total mass limits for these parameters. Documentation of compliance with nutrient allocations is attached. Name of Permittee Agency, Authority, Municipality \_\_\_\_\_\_ Initials of Responsible Agent (See Section G 2.b) \_\_\_\_

See Special Instructions (Form 3800-FM-BPNPSM0353-1) for additional information on Chesapeake Bay watershed requirements.

#### J. CHAPTER 94 CONSISTENCY DETERMINATION (See Section J of instructions)

Projects that propose the use of existing municipal collection, conveyance or wastewater treatment facilities, or the construction of collection and conveyance facilities to be served by existing municipal wastewater treatment facilities must be consistent with the requirements of Title 25, Chapter 94 (relating to Municipal Wasteload Management). If not previously included in Section F, include a general map showing the path of the sewage to the treatment facility. If more than one municipality or authority will be affected by the project, please obtain the information required in this section for each. Additional sheets may be attached for this purpose.

- 1. Project Flows 77,545 \_\_\_\_gpd
- 2. Total Sewage Flows to Facilities (pathway from point of origin through treatment plant)

When providing "treatment facilities" sewage flows, use Annual Average Daily Flow for "average" and Maximum Monthly Average Daily Flow for "peak" in all cases. For "peak flows" in "collection" and "conveyance" facilities, indicate whether these flows are "peak hourly flow" or "peak instantaneous flow" and how this figure was derived (i.e., metered, measured, estimated, etc.).

- a. Enter average and peak sewage flows for each proposed or existing facility as designed or permitted.
- b. Enter the average and peak sewage flows for the most restrictive sections of the existing sewage facilities.
- c. Enter the average and peak sewage flows, projected for 5 years (2 years for pump stations) through the most restrictive sections of the existing sewage facilities. Include existing, proposed (this project) and future project (other approved projects) flows.

To complete the table, refer to the instructions, Section J.

		d/or Permitted city (gpd)	b. Present	Flows (gpd)	c. Projecte 5 yea (2 years	rs (gpd)
	Average	Peak	Average	Peak	Average	Peak
Collection	2799500	9798200	103000	1337000	424400	1485300
Conveyance		44,900,000	5,380,000	6,930,000	5,590,000	7,055,000
Treatment	250,000,000	250,000,000	194,200,000	250,000,000	248,800,000	295,000,000

3. Collection and Conveyance Facilities

The questions below are to be answered by the sewer authority, municipality, or agency responsible for completing the Chapter 94 report for the collection and conveyance facilities. These questions should be answered in coordination with the latest Chapter 94 annual report and the above table. The individual(s) signing below must be legally authorized to make representation for the organization.

	YES	NO	
а.			This project proposes sewer extensions or tap-ins. Will these actions create a hydraulic overload within five years on any existing collection or conveyance facilities that are part of the system?

If yes, this sewage facilities planning module will not be accepted for review by the municipality, delegated local agency and/or DEP until all inconsistencies with Chapter 94 are resolved or unless there is an approved Corrective Action Plan (CAP) granting an allocation for this project. A letter granting allocations to this project under the CAP must be attached to the module package.

If no, a representative of the sewer authority, municipality, or agency responsible for completing the Chapter 94 report for the collection and conveyance facilities must sign below to indicate that the collection and conveyance facilities have adequate capacity and are able to provide service to the proposed development in accordance with both §71.53(d)(3) and Chapter 94 requirements and that this proposal will not affect that status.

b.	Collection System	
	Name of Agency, Authority, Municipality PWSA	
	Name of Responsible AgentRobert Herring	
	Agent Signature Maled Heavy Robert Herring 2023.02.02 14:30:31-05:00	Date 2/2/2023

C. Conveyance System  Name of Agency, Authority, Municipality ALCOSAN  Name of Responsible Agent  Agent Signature  Date		
Name of Responsible Agent Steven Briston  Agent Signature Briston  Agent Signature Briston  Agent Signature Briston  Date 2/13/2023  4. Treatment Facility  The questions below are to be answered by a representative of the facility permittee in coordination with the information in the table and the latest Chapter 94 report. The individual signing below must be legally authorized to make representation for the organization.  YES NO  a.		
Agent Signature  Date 2/13/2023  4. Treatment Facility  The questions below are to be answered by a representative of the facility permittee in coordination with the information in the table and the latest Chapter 94 report. The individual signing below must be legally authorized to make representation for the organization.  YES NO  a.		
Agent Signature		
4. Treatment Facility  The questions below are to be answered by a representative of the facility permittee in coordination with the information in the table and the latest Chapter 94 report. The individual signing below must be legally authorized to make representation for the organization.  YES NO  a.		
A. Treatment Facility  The questions below are to be answered by a representative of the facility permittee in coordination with the information in the table and the latest Chapter 94 report. The individual signing below must be legally authorized to make representation for the organization.  YES NO  a.		
The questions below are to be answered by a representative of the facility permittee in coordination with the information in the table and the latest Chapter 94 report. The individual signing below must be legally authorized to make representation for the organization.  YES NO  a.		
information in the table and the latest Chapter 94 report. The individual signing below must be legally authorized to make representation for the organization.  YES NO  a.		
a.		
If yes, this planning module for sewage facilities will not be reviewed by the municipality, delegated local agency and/or DEP until this inconsistency with Chapter 94 is resolved or unless there is an approved CAP granting an allocation for this project. A letter granting allocations to this project under the CAP must be attached to the planning module.  If no, the treatment facility permittee must sign below to indicate that this facility has adequate treatment capacity and is able to provide wastewater treatment services for the proposed development in accordance with both §71.53(d)(3) and Chapter 94 requirements and that this proposal will not impact that status.  b. Name of Agency, Authority, Municipality ALCOSAN  Name of Responsible Agent  Agent Signature  Date  Agent Signature  Date  Agent Signature  Date  Disposal OPTIONS (See Section K of instructions)  This section is for land development projects that propose construction of wastewater treatment facilities. Please note that, since these projects require permits issued by DEP, these projects may NOT receive final planning approval from a delegated local agency. Delegated local agencies must send these projects to DEP for final planning approval.  Check the appropriate box indicating the selected treatment and disposal option.  1. Spray irrigation (other than individual residential spray systems (IRSIS)) or other land application is proposed, and the information requested in Section K.1. of the planning module instructions are attached.		
agency and/or DEP until this inconsistency with Chapter 94 is resolved or unless there is an approved CAP granting an allocation for this project. A letter granting allocations to this project under the CAP must be attached to the planning module.  If no, the treatment facility permittee must sign below to indicate that this facility has adequate treatment capacity and is able to provide wastewater treatment services for the proposed development in accordance with both §71.53(d)(3) and Chapter 94 requirements and that this proposal will not impact that status.  b. Name of Agency, Authority, Municipality ALCOSAN  Name of Responsible Agent  Agent Signature  Date  H. TREATMENT AND DISPOSAL OPTIONS (See Section K of instructions)  This section is for land development projects that propose construction of wastewater treatment facilities. Please note that, since these projects require permits issued by DEP, these projects may NOT receive final planning approval from a delegated local agency. Delegated local agencies must send these projects to DEP for final planning approval.  Check the appropriate box indicating the selected treatment and disposal option.  1. Spray irrigation (other than individual residential spray systems (IRSIS)) or other land application is proposed, and the information requested in Section K.1. of the planning module instructions are attached.		
capacity and is able to provide wastewater treatment services for the proposed development in accordance with both §71.53(d)(3) and Chapter 94 requirements and that this proposal will not impact that status.  b. Name of Agency, Authority, Municipality ALCOSAN  Name of Responsible Agent Signature Agent		
Agent Signature  Date  Date  Date  Name of Responsible Agent  Date  Date  Name of Responsible Agent  Agent Signature  Date  Date  Name of Responsible Agent  Brisch  Date  Name of Responsible Agent  Signature  Date  Name of Responsible Agent  Agent Signature  Date  Name of Responsible Agent  Agent Signature  Date  Name of Responsible Agent  Agent Signature  Date  Name of Responsible Agent  Agent Signature  Date  Name of Responsible Agent  Agent Signature  Date  Name of Responsible Agent  Agent Signature  Date  Name of Responsible Agent  Agent Signature  Date  Name of Responsible Agent  Agent Signature  Name of Responsible Agent  Agent Signature  Date  Name of Responsible Agent  Agent Signature  Name of Responsible Agent  Agent Signature  Agent Signature  Date  Name of Responsible Agent  Agent Signature  Date  Name of Responsible Agent  Agent Signature  Name of Responsible Agent  Agent Signature  Agent Signature  Name of Responsible Agent  Agent Signature  Agent Signature  Name of Responsible Agent  Agent Signature  Agent Signature  Name of Responsible Agent  Name of Responsible Agent		
Agent Signature  Date  Date  Note  N		
<ul> <li>□ K. TREATMENT AND DISPOSAL OPTIONS (See Section K of instructions)</li> <li>This section is for land development projects that propose construction of wastewater treatment facilities. Please note that, since these projects require permits issued by DEP, these projects may NOT receive final planning approval from a delegated local agency. Delegated local agencies must send these projects to DEP for final planning approval.</li> <li>Check the appropriate box indicating the selected treatment and disposal option.</li> <li>□ 1. Spray irrigation (other than individual residential spray systems (IRSIS)) or other land application is proposed, and the information requested in Section K.1. of the planning module instructions are attached.</li> </ul>		
<ul> <li>□ K. TREATMENT AND DISPOSAL OPTIONS (See Section K of instructions)</li> <li>This section is for land development projects that propose construction of wastewater treatment facilities. Please note that, since these projects require permits issued by DEP, these projects may NOT receive final planning approval from a delegated local agency. Delegated local agencies must send these projects to DEP for final planning approval.</li> <li>Check the appropriate box indicating the selected treatment and disposal option.</li> <li>□ 1. Spray irrigation (other than individual residential spray systems (IRSIS)) or other land application is proposed, and the information requested in Section K.1. of the planning module instructions are attached.</li> </ul>		
<ul> <li>■ K. TREATMENT AND DISPOSAL OPTIONS (See Section K of instructions)</li> <li>This section is for land development projects that propose construction of wastewater treatment facilities. Please note that, since these projects require permits issued by DEP, these projects may NOT receive final planning approval from a delegated local agency. Delegated local agencies must send these projects to DEP for final planning approval.</li> <li>Check the appropriate box indicating the selected treatment and disposal option.</li> <li>□ 1. Spray irrigation (other than individual residential spray systems (IRSIS)) or other land application is proposed, and the information requested in Section K.1. of the planning module instructions are attached.</li> </ul>		
This section is for land development projects that propose construction of wastewater treatment facilities. Please note that, since these projects require permits issued by DEP, these projects may NOT receive final planning approval from a delegated local agency. Delegated local agencies must send these projects to DEP for final planning approval.  Check the appropriate box indicating the selected treatment and disposal option.  1. Spray irrigation (other than individual residential spray systems (IRSIS)) or other land application is proposed, and the information requested in Section K.1. of the planning module instructions are attached.		
that, since these projects require permits issued by DEP, these projects may NOT receive final planning approval from a delegated local agency. Delegated local agencies must send these projects to DEP for final planning approval.  Check the appropriate box indicating the selected treatment and disposal option.  1. Spray irrigation (other than individual residential spray systems (IRSIS)) or other land application is proposed, and the information requested in Section K.1. of the planning module instructions are attached.		
Check the appropriate box indicating the selected treatment and disposal option.  1. Spray irrigation (other than individual residential spray systems (IRSIS)) or other land application is proposed, and the information requested in Section K.1. of the planning module instructions are attached.		
proposed, and the information requested in Section K.1. of the planning module instructions are attached.		
Do Do La Laure is presented and the information requested in Section K-2 of the planning module		
2. Recycle and reuse is proposed and the information requested in Section K-2 of the planning module instructions is attached.		
3. A discharge to a dry stream channel is proposed, and the information requested in Section K.3. of the planning module instructions are attached.		
A discharge to a perennial surface water body is proposed, and the information requested in Section K.4. of the planning module instructions are attached.		
L. PERMEABILITY TESTING (See Section L of instructions)		
☐ The information required in Section L of the instructions is attached.		
M. PRELIMINARY HYDROGEOLOGIC STUDY (See Section M of instructions)		
☐ The information required in Section M of the instructions is attached.		

□N	. DETA	ILED HYDROGEOLOGIC STUDY (See Section N of instructions)		
	☐ The	detailed hydrogeologic information required in Section N. of the instructions is attached.		
Ο.	SEWA	GE MANAGEMENT (See Section O of instructions)		
		letion by the developer(project sponser), 4-5 for completion by the non-municipal facility agent and ion by the municipality)		
1.		Is connection to, or construction of, a DEP permitted, non-municipal sewage facility or a local agency permitted, community onlot sewage facility proposed.		
	to assur	espond to the following questions, attach the supporting analysis, and an evaluation of the options available e long-term proper operation and maintenance of the proposed non-municipal facilities. If No, skip the er of Section O.		
2.	Project f	Flows gpd		
	Yes	No		
3.		☐ Is the use of nutrient credits or offsets a part of this project?		
	If yes, a offsets v	ttach a letter of intent to puchase the necessary credits and describe the assurance that these credits and vill be available for the remaining design life of the non-municipal sewage facility;		
(For	completi	on by non-municipal facility agent)		
4.		on and Conveyance Facilities		
	The questions below are to be answered by the organization/individual responsible for the non-municipal collection and conveyance facilities. The individual(s) signing below must be legally authorized to make representation for the organization.			
	Ye: a. [			
	If yes	s, this sewage facilities planning module will not be accepted for review by the municipality, delegated local cy and/or DEP until this issue is resolved.		
	belov servi	, a representative of the organization responsible for the collection and conveyance facilities must sign v to indicate that the collection and conveyance facilities have adequate capacity and are able to provide ce to the proposed development in accordance with Chapter 71 §71.53(d)(3) and that this proposal will not that status.		
	b.	Collection System Name of Responsible Organization		
		Name of Responsible Agent		
		Agent Signature		
		Date		
	C.	Conveyance System		
		Name of Responsible Organization		
		Name of Responsible Agent		
		Agent Signature		
		Date		

# 3800-FM-BPNPSM0353 Rev. 2/2015 Form

5.	Trea	atment Facility				
	The mus	The questions below are to be answered by a representative of the facility permittee. The individual signing below must be legally authorized to make representation for the organization.				
	Yes No					
	a.			If this project proposes the use of an existing non-municipal wastewater treatment plant for the disposal of sewage, will this action create a hydraulic or organic overload at that facility?		
		If yes, the agency a	his plan and/or D	ning module for sewage facilities will not be reviewed by the municipality, delegated local EP until this issue is resolved.		
		If no, the treatment facility permittee must sign below to indicate that this facility has adequate treatment capacity and is able to provide wastewater treatment services for the proposed development in accordar with §71.53(d)(3) and that this proposal will not impact that status.				
	b.	Name of	f Facility			
		Name of	f Respor	nsible Agent		
		Agent Si	ignature			
(For	com	-		unicipality)		
6.		The SEI	LECTED	O OPTION necessary to assure long-term proper operation and maintenance of the proposed acilities is clearly identified with documentation attached in the planning module package.		
P.	PU	PUBLIC NOTIFICATION REQUIREMENT (See Section P of instructions)				
	new dev loca app noti	This section must be completed to determine if the applicant will be required to publish facts about the project in a newspaper of general circulation to provide a chance for the general public to comment on proposed new land development projects. This notice may be provided by the applicant or the applicant's agent, the municipality or the local agency by publication in a newspaper of general circulation within the municipality affected. Where an applicant or an applicant's agent provides the required notice for publication, the applicant or applicant's agent shall notify the municipality or local agency and the municipality and local agency will be relieved of the obligation to publish. The required content of the publication notice is found in Section P of the instructions.				
	To pub	To complete this section, each of the following questions must be answered with a "yes" or "no". Newspape publication is required if any of the following are answered "yes".				
	Yes No					
	1.			he project propose the construction of a sewage treatment facility?		
	2.		per day			
	3.		of \$100			
	4.		within t	e project lead to a major modification of the existing municipal administrative organizations the municipal government?		
	5.			e project require the establishment of <i>new</i> municipal administrative organizations within the pal government?		
	6.			e project result in a subdivision of 50 lots or more? (onlot sewage disposal only)		
	7.			he project involve a major change in established growth projections?		
	8,			he project involve a different land use pattern than that established in the municipality's Official le Plan?		

P. PUBLIC NOTIFICATION REQUIREMENT cont'd. (See Section P of instructions)					
	9. 🗌 🛛	Does the project involve the use of langed)?	ge volume onlot sewage disposal systems (Flow > 10,000		
	10. 🗌 🛛		a conflict between the proposed alternative and consistency ), (ii), (iii)?		
	11, 🗌 🖂	Will sewage facilities discharge into high			
	☐ Attached	is a copy of:			
		blic notice,			
	☐ all cor	nments received as a result of the notice,			
	☐ the mi	unicipal response to these comments.			
	☐ No comm	nents were received. A copy of the public	notice is attached.		
Q.	FALSE SW	/EARING STATEMENT (See Sectio	n Q of instructions)		
belie	ef. I understan	tements made in this component are truded that false statements in this componed falsification to authorities.	e and correct to the best of my knowledge, information and nt are made subject to the penalties of 18 PA C.S.A. §4904		
Sea	n M. Donnelly,	P.E	Su M		
Proi	ect Manager	Name (Print)	02-10-2023 Signature		
1 10]	cot Manager	Title	Date		
100	McMorris Road	I, Pittsburgh, PA 15205	4129214030		
		Address	Telephone Number		
R.	<b>REVIEW F</b>	EE (See Section R of instructions)			
proje mod "dele	ect and invoice lule prior to sub egated local ag	the project sponsor <b>OR</b> the project spon	nning module review. DEP will calculate the review fee for the sor may attach a self-calculated fee payment to the planning. (Since the fee and fee collection procedures may vary if a ject sponsor should contact the "delegated local agency" to		
	I request DEP calculate the review fee for my project and send me an invoice for the correct amount. I understand DEP's review of my project will not begin until DEP receives the correct review fee from me for the project.				
	I have calculated the review fee for my project using the formula found below and the review fee guidance in the instructions. I have attached a check or money order in the amount of \$9,700 payable to "Commonwealth of PA, DEP". Include DEP code number on check. I understand DEP will not begin review of my project unless it receives the fee and determines the fee is correct. If the fee is incorrect, DEP will return my check or money order, send me an invoice for the correct amount. I understand DEP review will NOT begin until I have submitted the correct fee.				
	I request to be exempt from the DEP planning module review fee because this planning module creates <b>only</b> or new lot and is the <b>only</b> lot subdivided from a parcel of land as that land existed on December 14, 1995. I realize the subdivision of a second lot from this parcel of land shall disqualify me from this review fee exemption. I am furnishing the following deed reference information in support of my fee exemption.				
	County Record	er of Deeds for	County, Pennsylvania		
	•		Book Number		
	Page Number		Date Recorded		

#### R. REVIEW FEE (continued)

Formula:

1. For a new collection system (with or without a Clean Streams Law Permit), a collection system extension, or individual tap-ins to an existing collection system use this formula.

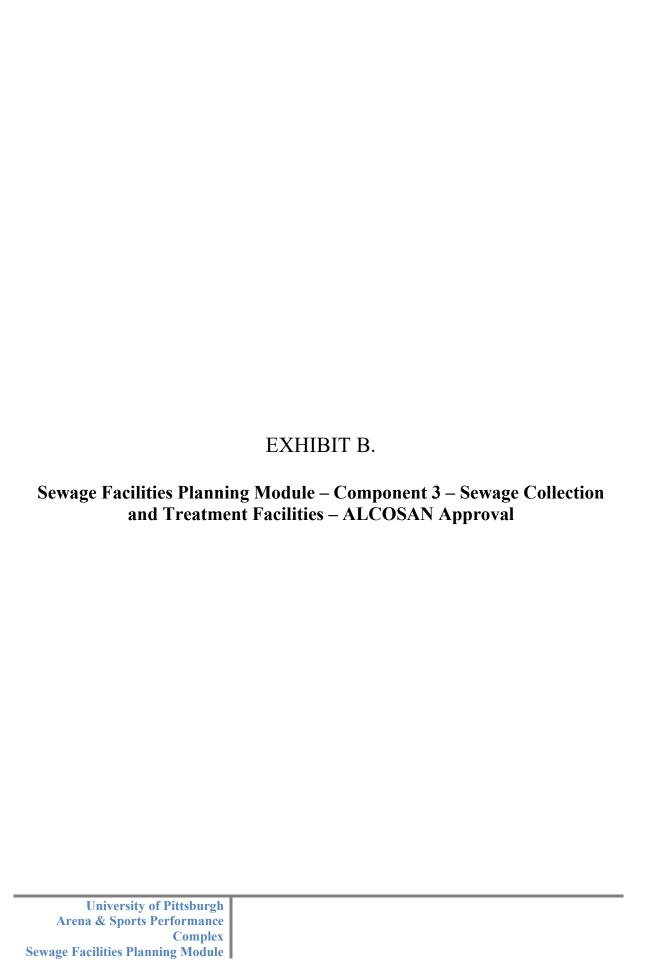
The fee is based upon:

- The number of lots created or number of EDUs whichever is higher.
- For community sewer system projects, one EDU is equal to a sewage flow of 400 gallons per day.
- 2. For a surface or subsurface discharge system, use the appropriate one of these formulae.
  - A. A new surface discharge greater than 2000 gpd will use a flat fee:
    - \$ 1,500 per submittal (non-municipal)
    - \$ 500 per submittal (municipal)
  - B. An increase in an existing surface discharge will use:

to a maximum of \$1,500 per submittal (non-municipal) or \$500 per submittal (municipal)

The fee is based upon:

- The number of lots created or number of EDUs whichever is higher.
- For community sewage system projects one EDU is equal to a sewage flow of 400 gallons per day.
- For non-single family residential projects, EDUs are calculated using projected population figures
- C. A sub-surface discharge system that requires a permit under The Clean Streams Law will use a flat fee:
  - \$ 1,500 per submittal (non-municipal)
  - \$ 500 per submittal (municipal)





#### **Members of the Board**

Sylvia C. Wilson Chair Person

Shannah Tharp-Gilliam, Ph.D. Harry Readshaw Emily Kinkead Paul Klein Theresa Kail-Smith Darrin Kelly

Arletta Scott Williams
Executive Director

Douglas A. Jackson, P.E. Director Operations & Maintenance

Michelle M. Buys, P.E. Director Environmental Compliance

Kimberly N. Kennedy, P.E. Director Engineering & Construction

Karen Fantoni, CPA, CGMA Director Finance

Michael Lichte, P.E. Director Regional Conveyance

Jeanne K. Clark
Director
Governmental Affairs

Joseph Vallarian Director Communications

Julie Motley-Williams Director Administration

Phil Cole Chief Information Officer Information Technology February 13, 2023

Nika Finkelsteyn, E.I.T The Gateway Engineers, Inc. 100 McMorris Road Pittsburgh, PA 15205

Re: University of Pittsburgh – Arena & Sports Performance Complex City of Pittsburgh - 4<sup>th</sup> Ward PA DEP Sewage Facilities Planning Module ALCOSAN Direct Connection M-29-00

Dear Ms. Finkelsteyn:

We have reviewed the Component 3 Planning Module for the referenced project to be located in the City of Pittsburgh, 4<sup>th</sup> Ward. The project will generate a peak flow of 77,545 gpd in the ALCOSAN Monongahela River Interceptor and Woods Run Treatment Plant.

The capacity of the ALCOSAN M-29-00 Regulator Structure is approximately 44.9 MGD. The monitored peak dry weather flow is approximately 6.83 MGD. Dry weather capacity exists for this connection. However, the ALCOSAN Monongahela River Interceptor does not have the capacity for the flows generated by tributary communities during wet weather periods. This limitation will be addressed as ALCOSAN implements its Clean Water Plan.

ALCOSAN has completed and signed the sections required in the Component 3 module and requests that this letter be made part of the planning module submission. If you have any questions regarding this matter, please contact me at 412-742-1530.

Sincerely,

ALLEGHENY COUNTY SANITARY AUTHORITY

Steven Bristol Project Engineer I

Attachment

Christina Dean (w/o attachment)
Dan Thornton (w/o attachment)

Michael Lichte (w/o attachment)

Robert Herring/ PWSA (w/o attachment) Thomas Flanagan/ PADEP (w/o attachment) Fred Fields/ ACHD (w/o attachment)

# EXHIBIT C. PWSA Water and Sewer Availability Letter



06/10/2022

Katherine M. Laub, E.I.T. The Gateway Engineers, Inc 100 McMorris Rd, Pittsburgh PA 15205-9445

RE: Water and Sewer Availability

3719 Terrace St, Pittsburgh PA

Dear Katherine M. Laub, E.I.T.

In response to your inquiry concerning water and sewer availability for the area referenced above, please be advised that water and sewer service will be provided in accordance with the policies and procedures of the Pittsburgh Water and Sewer Authority as described below:

Sewer service available: Yes Water service available: Yes

8" Terrace Street 8" Sutherland Drive 15" DeSoto Street 15" Sutherland Drive

We wish to advise you that, if it is your desire to tap our water and sewer mains for service, your plans must be approved through a development permit application in accordance with the PWSA Developer's Manual.

Please note that the Authority in no way guarantees that the available lines have the capacity or pressure adequate for your project's needs. It is the responsibility of the project developer, design consultant, and/or architects to determine, at their expense, the adequacy of the existing water system to fulfill their needs.

If you have any questions, please feel free to contact me at (412) 255-8800 x 8030. Thank you. Sincerely,

Every M. Doon

Wendy M. Dean **Engineering Tech II**  EXHIBIT D.

**Project Narrative** 

#### **Project Narrative**

Arena & Sports Performance Complex 3719 Terrace St, 4<sup>th</sup> Ward, City of Pittsburgh

The proposed Arena & Sports Performance Complex (ASPC), owned by University of Pittsburgh, involves the development of a six-story arena and three-story sports performance complex. These areas are intended for student as well as public use. The project will disturb up to 6.51 acres.

For the purpose of sewage flow/water consumption calculations, the Floor Event occupancy estimate—provided by the University of Pittsburgh—was used to calculate the proposed peak sewage flows. The proposed floor plans and peak flows provided in Table 2-1 of PWSA's Developers Manual were used to determine the proposed peak sewage flow/water consumption. In the proposed plans, the peak flow will total 77,545 GPD, or 194 EDUs. Refer to the enclosed calculation sheet and floor plans for details regarding the breakdown of the peak sewage flow/water consumption estimates.

The proposed storm and sanitary connections will be separated on site and will wye together 5' from the PWSA-owned sewer. The proposed sanitary and storm laterals will tie into a proposed PWSA 12" combination gravity sewer along Terrace Street. The sewer connects into the Monongahela River Interceptor (M-27) Sewer and then to ALCOSAN's treatment plant where it receives final treatment.

#### Flow Calculation Summary

#### Present Flows – Flow Monitoring

One month of flow monitoring was completed by Drnach Environmental at MH027P015 to determine the existing average and peak flows present in the sewer of interest. Flow monitoring began on November 9<sup>th</sup>, 2022 and ended on December 8<sup>th</sup>, 2022. **Analysis of the received data** reports an existing average flow of 0.103 MGD and an instantaneous peak of 1.337 MGD.

#### **Design Capacity**

The existing sewer's average and peak hydraulic capacity were calculated by determining the existing slope of the sewer of interest using the 3RWW Sewer Atlas between the monitoring manhole (MH027P015) and the next manhole (MH027P001), as well as the horizontal distance between the identified manhole lid locations. The sewer was analyzed under full flow conditions, and a peaking factor of 3.5 (combined sewer) was applied to obtain the peak hydraulic capacity per the PWSA Developer's Manual. The average hydraulic capacity was calculated to be 2.799 MGD and the peak hydraulic capacity was calculated to be 9.798 MGD.

#### 5-Year Projected Flow

Using the equations in the PWSA Developer's Manual, the project flow, 77,545 GPD, was added to the present average and peak flows to determine the projected flow in five (5) years. The projected average flow is estimated to be 0.424 MGD and the projected peak flow is estimated to be 1.485 MGD. Since the 5-year flows are less than the calculated design capacity of the sewer, the additional flow due to the construction of University of Pittsburgh's ASPC will not overload the sewer.

#### **Sewer Flow Mapping**

Arena & Sports Performance Complex

3719 Terrace St., 4th Ward, City of Pittsburgh

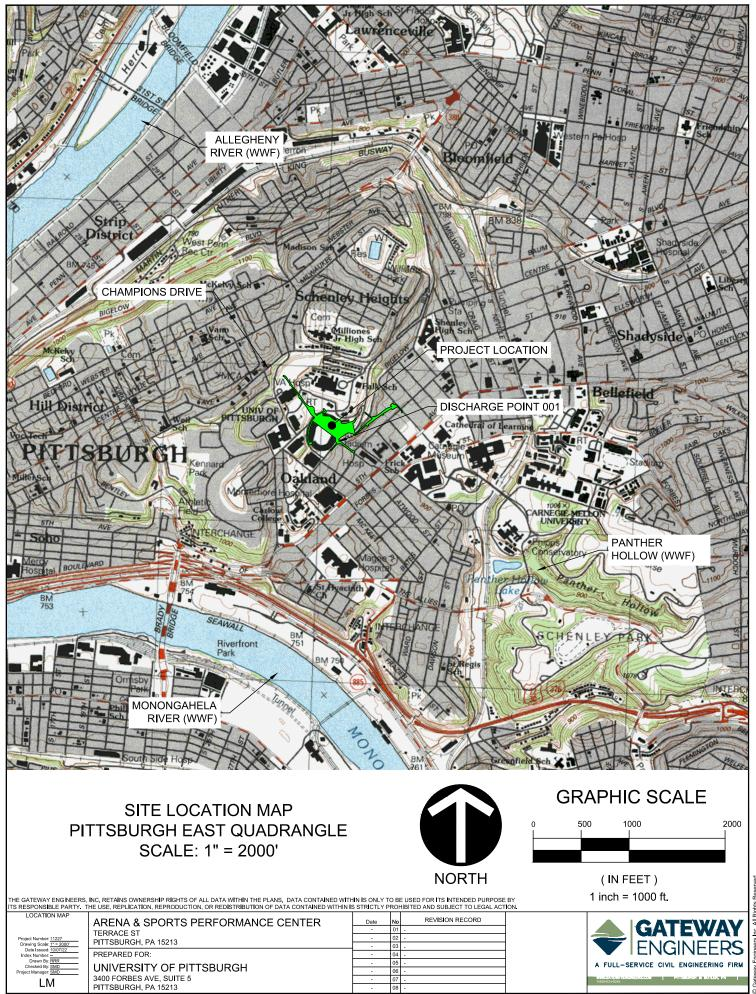


Source: 3 River's Wet Weather Sewer Atlas

Project Location

# EXHIBIT E.

**USGS Site Location Map** 



# EXHIBIT F.

**Sewage Flow Calculations** 

#### **Sewage Flow Calculations**

University of Pittsburgh – Arena & Sports Performance Complex Terrace Street, 4th Ward, City of Pittsburgh, Allegheny County

The University of Pittsburgh is proposing the construction of an Arena & Sports Performance Complex along Terrace Street and Allequippa Street in the City of Pittsburgh, Allegheny County, Pennsylvania.

#### **Project Proposed Units/Persons**

The Level 200 occupancy varies depending on whether the arena is being used for a floor event or for a game. The Floor Event occupancy was utilized for peak flow calculations since the Floor Event peak sewage flow is greater than the Game Day peak sewage flow.

1. Employee/Student Occupancy (Non-spectator areas)

Level 100 (Storage and Mechanical areas only)

= 7 employees/ students/ persons

Level 200 (Floor Event) (Business, Concessions, Locker room, Storage and Mechanical areas)

= 147 employees/ students/ persons

Level 300 (Business, Camera Platform, Concessions, Drink Rail, Exercise Room, Locker room,

Storage and Mechanical areas)

= 760 employees/ students/ persons

Level 400 (Business, Concessions, Exercise Room, Locker room, Storage and Mechanical areas)

= 263 employees/ students/ persons

Level 500 (Business, Exercise Room, Kitchen, Locker room, Storage and Mechanical areas)

= 366 employees/ students/ persons

Level 600 (Business, Exercise Room, Locker room, Shops and Vocational areas, Storage and Mechanical areas)

= 260 employees/ students/ persons

Total Number of Employees, Students = 1,803 employees/ students/ persons

2. Assembly Area Occupancy (Spectator areas)

Level 200 (Floor Event) = 1,226 spectatorsLevel 300 = 2,171 spectatorsLevel 400 = 225 spectatorsLevel 500 = 39 spectatorsLevel 600 = 159 spectators

Total Number of Spectators = 3,820 spectators/ persons

#### **Project Proposed Flow**

Flow per PWSA Developers Manual Table 1 of Section 3: (per code, Schools and Restaurants most similar uses to the non-assembly and assembly areas of the building)

#### 1. Non-spectator areas

Schools (with cafeterias, gym and showers per student and employee) = 25 GPD/Employee, Student, Person

#### Sewage Flow/Water Consumption

(1,803 employee, student) x (25 GPD per employee, student, person) = **45,075 GPD** 

#### 2. Spectator areas

Restaurants (kitchen and toilet wastes, single-service utensils/person) = 8.5 GPD/Spectator, Person (3,820 spectator, person) x (8.5 GPD per person) = **32,470 GPD** 

**Peak Sewage Flow** (summation of non-spectator and spectator flows) = **77,545 GPD** 77,545 GPD / 400 = 193.9 EDUs =**194 EDUs** 

**Peak Water Demand** (summation of non-spectator and spectator flows) = 77,545 GPD 77,545 GPD / 400 = 193.9 EDUs = 194 EDUs

# EXHIBIT G. Flow Calculations (Signed and Sealed)

University of Pittsburgh Arena & Sports Performance

Sewage Facilities Planning Module

Complex

ASPC - MH027P015		
Sewage Capacity Calculations		
Pipe Diameter (per Flow Monitoring Report) =	15	
Upstream Invert Elevation (per 3RWW Sewer Atlas) =	967.14	
Downstream Invert Elevation (per 3RWW Sewer Atlas) =	954.20	
Pipe Length (per 3RWW Sewer Atlas) =	155	ft
Slope =	8.35	%
Mannings n =	0.016	(Brick)
Design Capacity		
Sewer Type (Combined/Separate)	Combined	
Peaking Factor	3.5	
Peak Hydraulic Capacity (Using Mannings Equation full-flow)	15.16	cfs
	9,798,166	GPD
Average Hydraulic Capacity (Peak Capacity divided by Peaking Factor)	2,799,476	GPD
Present Flows - MH027P015		
Present Average Flows (Flow data, refer to "Data Analysis" spreadsheet)	0.103	MGD
	103,000	GPD
Present Peak Flows (Flow data, refer to "Data Analysis" spreadsheet)	1.337	MGD
	1,337,000	GPD
Project Flow		
Project Flow 77,545 GPD		
·		
Projected Flows		
Projected Peak [(Present Peak Flow + Project Flow) x 1.05]	1,485,272	*GPD
Projected Average (Projected Peak Flow divided by Peaking Factor)	424,364	*GPD

<sup>\*</sup>Projected Flows are less than the Design Capacity





# EXHIBIT H.

**Alternatives Analysis** 

#### **Alternative Analysis**

University of Pittsburgh – Arena & Sports Performance Complex 3719 Terrace Street, 4th Ward, City of Pittsburgh, PA 15213

The proposed short-term and long-term ultimate method of sanitary sewage conveyance and treatment from the Arena & Sports Performance Complex (ASPC) project involves the construction of a new structure which consists of a six-story Arena and a three-story Sports Performance Center, the use of adequately designed storm and sanitary sewer laterals, owned and maintained by the property owner, connecting into the PWSA 12" combination sewer system located to the south of the Peterson Event Center. This public sewer connects into the ALCOSAN Monongahela River Interceptor and sewage flows via gravity through the interceptor sewer to the ALCOSAN Treatment Plant at Woods Run.

The project site is located within the Educational/Medical Institution (EMI) zoning district and is surrounded by academic buildings, UPMC hospitals, Veterans Affairs Medical Center, residential housing, and house campus buildings. Adjacent properties utilize the existing public sewer system as their ultimate sewage disposal conveyance system and the ALCOSAN Treatment Plant as their ultimate sewage treatment method. Additionally, 3719 Terrace Street in its existing conditions ties into the existing public sewer system and uses the ALCOSAN Treatment Plant as its ultimate sewage treatment method.

There are no feasible sewage disposal alternatives because access to the public sewer system is available, and the proposed building and a required PWSA easement will encompass most of the 41.41-acre lot. If public sewers were not available, sewage could be temporarily stored using on-site holding tanks and trucked to an off-site facility; however, this alternative is not permissible as a long-term disposal solution according to 25 Pa. Code §71.63(c) because the proposed flow exceeds 800 GPD.

# EXHIBIT I.

Sewage Facilities Planning Module – Component 4A – Municipal Planning Agency Review



# COMMONWEALTH OF PENNSYLVANIA DEPARTMENT OF ENVIRONMENTAL PROTECTION BUREAU OF CLEAN WATER

# INSTRUCTIONS FOR COMPLETING COMPONENT 4A MUNICIPAL PLANNING AGENCY REVIEW

Remove and recycle these instructions prior to mailing component to the approving agency.

#### **Background**

This component, Component 4, is used to obtain the comments of planning agencies and/or health departments having jurisdiction over the project area. It is used in conjunction with other planning module components appropriate to the characteristics of the project proposed.

#### **Who Should Complete the Component?**

The component should be completed by any existing municipal planning agency, county planning agency, planning agency with areawide jurisdiction, and/or health department having jurisdiction over the project site. It is divided into sections to allow for convenient use by the appropriate agencies.

The project sponsor must forward copies of this component, along with supporting components and data, to the appropriate planning agency(ies) and health department(s) (if any) having jurisdiction over the development site. These agencies are responsible for responding to the questions in their respective sections of Component 4, as well as providing whatever additional comments they may wish to provide on the project plan. After the agencies have completed their review, the component will be returned to the applicant. The agencies have 60 days in which to provide comments to the applicant. If the agencies fail to comment within this 60 day period, the applicant may proceed to the next stage of the review without the comments. The use of registered mail or certified mail (return receipt requested) by the applicant when forwarding the module package to the agencies will document a date of receipt.

After receipt of the completed Component 4 from the planning agencies, or following expiration of the 60 day period without comments, the applicant must submit the entire component package to the municipality having jurisdiction over the project area for review and action. If approved by the municipality, the proposed plan, along with the municipal action, will be forwarded to the approving agency (Department of Environmental Protection or delegated local agency). The approving agency, in turn, will either approve the proposed plan, return it as incomplete, or disapprove the plan, based upon the information provided.

#### Instructions for Completing Planning Agency and/or Health Department Review Component

#### Section A. Project Name

Enter the project name as it appears on the accompanying sewage facilities planning module component (Component 2, 2m, 3, 3s or 3m).

#### Section B. Review Schedule

Enter the date the package was received by the reviewing agency, and the date that the review was completed.

#### Section C. Agency Review

- 1. Answer the yes/no questions and provide any descriptive information necessary on the lines provided. Attach additional sheets, if necessary.
- 2. Complete the name, title, and signature block.

#### Section D. Additional Comments

The Agency may provide whatever additional comment(s) it deems necessary, as described in the form. Attach additional sheets, if necessary.



# COMMONWEALTH OF PENNSYLVANIA DEPARTMENT OF ENVIRONMENTAL PROTECTION BUREAU OF CLEAN WATER

DEP Code #:	

# SEWAGE FACILITIES PLANNING MODULE COMPONENT 4A - MUNICIPAL PLANNING AGENCY REVIEW

Note to Project Sponsor: To expedite the review of your proposal, one copy of your completed planning module package and one copy of this Planning Agency Review Component should be sent to the local municipal planning agency for their comments. SECTION A. **PROJECT NAME** (See Section A of instructions) **Project Name** Arena & Sports Performance Complex SECTION B. **REVIEW SCHEDULE** (See Section B of instructions) 1. Date plan received by municipal planning agency 2/24/2023 2. Date review completed by agency 3/3/2023 SECTION C. **AGENCY REVIEW** (See Section C of instructions) Yes No Is there a municipal comprehensive plan adopted under the Municipalities Planning Code W (53 P.S. 10101, et seq.)? □ N/A Is this proposal consistent with the comprehensive plan for land use? 2. If no, describe the inconsistencies Is this proposal consistent with the use, development, and protection of water resources? M П 3. If no, describe the inconsistencies Is this proposal consistent with municipal land use planning relative to Prime Agricultural Land Preservation? X 5. Does this project propose encroachments, obstructions, or dams that will affect wetlands? If yes, describe impacts \_\_\_\_\_ Will any known historical or archaeological resources be impacted by this project? If yes, describe impacts \_\_\_\_\_ X Will any known endangered or threatened species of plant or animal be impacted by this 7. project? If yes, describe impacts \_\_\_\_\_ Is there a municipal zoning ordinance? 8. 9. Is this proposal consistent with the ordinance? If no, describe the inconsistencies X 10. Does the proposal require a change or variance to an existing comprehensive plan or zoning ordinance? 11. Have all applicable zoning approvals been obtained?

12. Is there a municipal subdivision and land development ordinance?

#### 3850-FM-BCW0362A 6/2016

SECTION C.		AGENO	AGENCY REVIEW (continued)			
Yes	No					
×		13.	Is this proposal consistent with the ordinance?			
			If no, describe the inconsistencies			
×		14.	Is this plan consistent with the municipal Official Sewage Facilities Plan?			
			If no, describe the inconsistencies			
	$\times$	15.	Are there any wastewater disposal needs in the area adjacent to this proposal that should be considered by the municipality?			
			If yes, describe			
	×	16.	Has a waiver of the sewage facilities planning requirements been requested for the residual tract of this subdivision?			
			If yes, is the proposed waiver consistent with applicable ordinances?			
			If no, describe the inconsistencies			
		17.	Name, title and signature of planning agency staff member completing this section:  Name: Kyla Prendergast			
			Title: Senior Environmental Planner			
			Signature: Kyla Prendergast			
			Date: 3/3/23 0			
			Name of Municipal Planning Agency: City of Pittsburgh Department of City Planning			
			Address 100 Ross St, Suite 202, Pittsburgh, PA 15219			
			Telephone Number: 412-522-6551			
SECTION D. ADDITIONAL COMMENTS (See Section D of instructions)						
This component does not limit municipal planning agencies from making additional comments concerning the relevancy of the proposed plan to other plans or ordinances. If additional comments are needed, attach additional sheets.						
The planning agency must complete this component within 60 days.						
This component and any additional comments are to be returned to the applicant.						

# EXHIBIT J.

Sewage Facilities Planning Module – Component 4C – County or Joint Health Department Review



## **ALLEGHENY**

February 22, 2023

Nika Finkelsteyn E.I.T. Gateway Engineers, Inc. 100 McMorris Road Pittsburgh, PA 15205

RE: SEWAGE FACILITIES PLANNING MODULE; ALLEGHENY COUNTY

University of Pittsburgh Arena & Sports Performance Complex, City of Pittsburgh

Dear Ms. Finkelsteyn:

Enclosed is a signed copy of Component 4C, County or Joint County Health Department Review, for the above-referenced development. This Planning Module Component was received on February 21, 2023. The project proposes the following:

Project Description: University of Pittsburgh Arena & Sports Performance

Complex. Proposing the development of a six-story arena and three story sports performance complex for student and public use on a site of approx. 6.51 acres located at 3719 Terrace Street in the City of Pittsburgh,

Allegheny County.

Sewage Flow: 77,545 GPD

Conveyance: The flow from this site will be conveyed to the

Pittsburgh Water and Sewer Authority (PWSA) collection system to the ALCOSAN Monongahela River Interceptor and then to the ALCOSAN

Treatment Plant at Woods Run.

Sewer's Owner: PWSA (collection) and ALCOSAN (interceptor)

Sewage Treatment Plant: ALCOSAN





Ms. Nika Finkelsteyn E.I.T. February 22, 2023 Page 2

Please be advised that a permit must be obtained from the Allegheny County Health Department's (ACHD) Plumbing Section prior to commencing any plumbing work for the proposed project. Plumbing work for which an ACHD Plumbing Permit must be obtained includes any plumbing work done on the site and any sewers, which will not be owned and operated by a municipality or a sewer authority.

In addition, it should be noted that the approval of this sewage facilities planning module does not include approval of pipe size and/or type. Approval for pipe size and/or type must be obtained by filing a specific plumbing plan with the ACHD's Plumbing Section. If you should have any questions relative to ACHD's plumbing requirements, please contact Drew Grese, Plumbing Program Manager at 412-578-8055.

The ACHD has no objection to the approval of this project. If you have any questions, please call me at 412-578-8388.

Sincerely.

Gina Caliguri

Environmental Health Administrator II / Compliance Officer

Water Pollution Control & Solid Waste Management

Enclosure

cc: Mahbuba Iasmin, PA Department of Environmental Protection w/attachment Drew Grese, ACHD w/attachment

3850-FM-BCW0362C 6/2016 Instructions

pennsylvania

DEPARTMENT OF ENVIRONMENTAL
PROTECTION

# COMMONWEALTH OF PENNSYLVANIA DEPARTMENT OF ENVIRONMENTAL PROTECTION BUREAU OF CLEAN WATER

# INSTRUCTIONS FOR COMPLETING COMPONENT 4C COUNTY OR JOINT HEALTH DEPARTMENT REVIEW

Remove and recycle these instructions prior to mailing component to the approving agency.

### Background

This component, Component 4, is used to obtain the comments of planning agencies and/or health departments having jurisdiction over the project area. It is used in conjunction with other planning module components appropriate to the characteristics of the project proposed.

### Who Should Complete the Component?

The component should be completed by any existing municipal planning agency, county planning agency, planning agency with areawide jurisdiction, and/or health department having jurisdiction over the project site. It is divided into sections to allow for convenient use by the appropriate agencies.

The project sponsor must forward copies of this component, along with supporting components and data, to the appropriate planning agency(ies) and health department(s) (if any) having jurisdiction over the development site. These agencies are responsible for responding to the questions in their respective sections of Component 4, as well as providing whatever additional comments they may wish to provide on the project plan. After the agencies have completed their review, the component will be returned to the applicant. The agencies have 60 days in which to provide comments to the applicant. If the agencies fail to comment within this 60 day period, the applicant may proceed to the next stage of the review without the comments. The use of registered mail or certified mail (return receipt requested) by the applicant when forwarding the module package to the agencies will document a date of receipt.

After receipt of the completed Component 4 from the planning agencies, or following expiration of the 60 day period without comments, the applicant must submit the entire component package to the municipality having jurisdiction over the project area for review and action. If approved by the municipality, the proposed plan, along with the municipal action, will be forwarded to the approving agency (Department of Environmental Protection or delegated local agency). The approving agency, in turn, will either approve the proposed plan, return it as incomplete, or disapprove the plan, based upon the information provided.

### Instructions for Completing Planning Agency and/or Health Department Review Component

#### Section A. Project Name

Enter the project name as it appears on the accompanying sewage facilities planning module component (Component 2, 2m, 3, 3s or 3m).

#### Section B. Review Schedule

Enter the date the package was received by the reviewing agency, and the date that the review was completed.

#### Section C. Agency Review

- 1. Answer the yes/no questions and provide any descriptive information necessary on the lines provided. Attach additional sheets, if necessary.
- 2. Complete the name, title, and signature block.

#### Section D. Additional Comments

The Agency may provide whatever additional comment(s) it deems necessary, as described in the form. Attach additional sheets, if necessary.



# COMMONWEALTH OF PENNSYLVANIA DEPARTMENT OF ENVIRONMENTAL PROTECTION BUREAU OF CLEAN WATER

DEP Code #:	

# SEWAGE FACILITIES PLANNING MODULE COMPONENT 4C - COUNTY OR JOINT HEALTH DEPARTMENT REVIEW

Note to Project Sponsor: To expedite the review of your proposal, one copy of your completed planning module package and one copy of this Planning Agency Review Component should be sent to the county or joint county health department for their comments. PROJECT NAME (See Section A of instructions) SECTION A. **Project Name** University of Pittsburgh Arena & Sports Performance Complex SECTION B. REVIEW SCHEDULE (See Section B of instructions) Date plan received by county or joint county health department February 21, 2023 1. Agency name Allegheny County Health Department (ACHD) 2. Date review completed by agency February 22, 2023 SECTION C. AGENCY REVIEW (See Section C of instructions) Yes No Is the proposed plan consistent with the municipality's Official Sewage Facilities Plan?  $\boxtimes$ 1. If no, what are the inconsistencies?  $\boxtimes$ Are there any wastewater disposal needs in the area adjacent to this proposal that should be 2. considered by the municipality? If yes, describe \_\_  $\boxtimes$ Is there any known groundwater degradation in the area of this proposal? 3. If yes, describe  $\boxtimes$ The county or joint county health department recommendation concerning this proposed plan is as 4. follows: ACHD recommends approval. See attached letter. Name, title and signature of person completing this section: 5. Name: Gina Caliguri Title: Environmental Health Administrator II / Compliance Officer Signature: Date: February 22, 2023 Name of County Health Department: ACHD Address: 301 39th Street, Building #5, Pittsburgh, PA 15224-1318 Telephone Number: 412-578-8388 ADDITIONAL COMMENTS (See Section D of instructions) SECTION D. This component does not limit county planning agencies from making additional comments concerning the relevancy of the proposed plan to other plans or ordinances. If additional comments are needed, attach additional sheets. The county planning agency must complete this component within 60 days. This component and any additional comments are to be returned to the applicant.

EXHIBIT K.

**PNDI Receipt** 

### 1. PROJECT INFORMATION

Project Name: Arena & Sports Performance Complex

Date of Review: 8/17/2022 03:40:22 PM

Project Category: Development, New public/community development (school, library, church, museum)

Project Area: **4.20 acres** County(s): **Allegheny** 

Township/Municipality(s): PITTSBURGH

ZIP Code:

Quadrangle Name(s): **PITTSBURGH EAST** Watersheds HUC 8: **Lower Monongahela** 

Watersheds HUC 12: Streets Run-Monongahela River

Decimal Degrees: 40.444660, -79.961714

Degrees Minutes Seconds: 40° 26' 40.7756" N, 79° 57' 42.1721" W

#### 2. SEARCH RESULTS

Agency	Results	Response
PA Game Commission	No Known Impact	No Further Review Required
PA Department of Conservation and Natural Resources	No Known Impact	No Further Review Required
PA Fish and Boat Commission	No Known Impact	No Further Review Required
U.S. Fish and Wildlife Service	No Known Impact	No Further Review Required

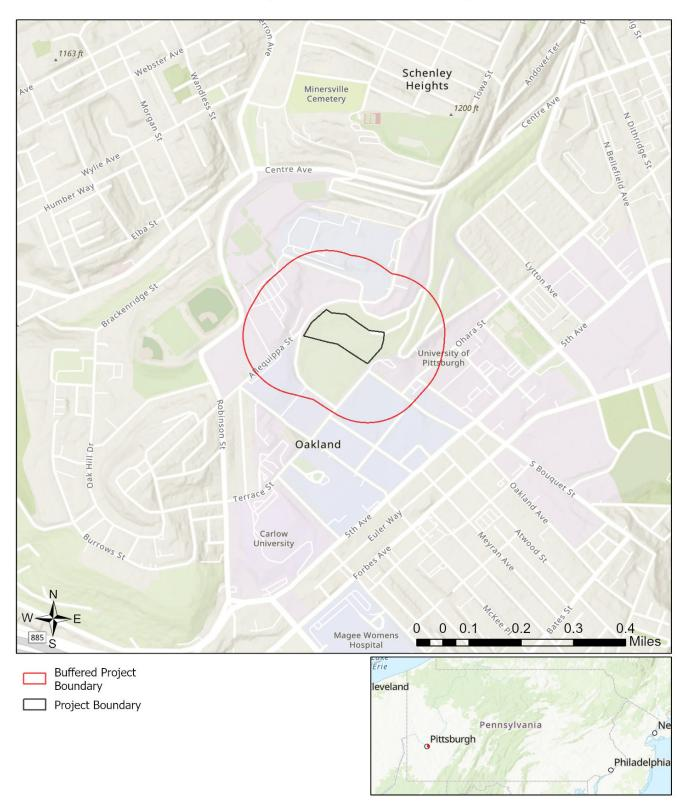
As summarized above, Pennsylvania Natural Diversity Inventory (PNDI) records indicate no known impacts to threatened and endangered species and/or special concern species and resources within the project area. Therefore, based on the information you provided, no further coordination is required with the jurisdictional agencies. This response does not reflect potential agency concerns regarding impacts to other ecological resources, such as wetlands.

## Arena & Sports Performance Complex



Sources: Esri, Airbus DS, USGS, NGA, NASA, CGIAR, N Robinson, NCEAS, NLS, OS, NMA, Geodatastyrelsen, Rijkswaterstaat, GSA, Geoland, FEMA, Intermap and the GIS user community

### Arena & Sports Performance Complex



Sources: Esri, Airbus DS, USGS, NGA, NASA, CGIAR, N Robinson, NCEAS, NLS, OS, NMA, Geodatastyrelsen, Rijkswaterstaat, GSA, Geoland, FEMA, Intermap and the GIS user community

### RESPONSE TO QUESTION(S) ASKED

Q1: The proposed project is in the range of the Indiana bat. Describe how the project will affect bat habitat (forests, woodlots and trees) and indicate what measures will be taken in consideration of this. Round acreages up to the nearest acre (e.g., 0.2 acres = 1 acre).

Your answer is: No forests, woodlots or trees will be affected by the project.

**Q2:** Is tree removal, tree cutting or forest clearing of 40 acres or more necessary to implement all aspects of this project?

Your answer is: No

#### 3. AGENCY COMMENTS

Regardless of whether a DEP permit is necessary for this proposed project, any potential impacts to threatened and endangered species and/or special concern species and resources must be resolved with the appropriate jurisdictional agency. In some cases, a permit or authorization from the jurisdictional agency may be needed if adverse impacts to these species and habitats cannot be avoided.

These agency determinations and responses are **valid for two years** (from the date of the review), and are based on the project information that was provided, including the exact project location; the project type, description, and features; and any responses to questions that were generated during this search. If any of the following change: 1) project location, 2) project size or configuration, 3) project type, or 4) responses to the questions that were asked during the online review, the results of this review are not valid, and the review must be searched again via the PNDI Environmental Review Tool and resubmitted to the jurisdictional agencies. The PNDI tool is a primary screening tool, and a desktop review may reveal more or fewer impacts than what is listed on this PNDI receipt. The jurisdictional agencies **strongly advise against** conducting surveys for the species listed on the receipt prior to consultation with the agencies.

### **PA Game Commission**

#### **RESPONSE:**

No Impact is anticipated to threatened and endangered species and/or special concern species and resources.

## PA Department of Conservation and Natural Resources RESPONSE:

No Impact is anticipated to threatened and endangered species and/or special concern species and resources.

# PA Fish and Boat Commission RESPONSE:

No Impact is anticipated to threatened and endangered species and/or special concern species and resources.

# U.S. Fish and Wildlife Service RESPONSE:

No impacts to **federally** listed or proposed species are anticipated. Therefore, no further consultation/coordination under the Endangered Species Act (87 Stat. 884, as amended; 16 U.S.C. 1531 et seq. is required. Because no take of federally listed species is anticipated, none is authorized. This response does not reflect potential Fish and Wildlife Service concerns under the Fish and Wildlife Coordination Act or other authorities.

Project Search ID: PNDI-763897

#### 4. DEP INFORMATION

The Pa Department of Environmental Protection (DEP) requires that a signed copy of this receipt, along with any required documentation from jurisdictional agencies concerning resolution of potential impacts, be submitted with applications for permits requiring PNDI review. Two review options are available to permit applicants for handling PNDI coordination in conjunction with DEP's permit review process involving either T&E Species or species of special concern. Under sequential review, the permit applicant performs a PNDI screening and completes all coordination with the appropriate jurisdictional agencies prior to submitting the permit application. The applicant will include with its application, both a PNDI receipt and/or a clearance letter from the jurisdictional agency if the PNDI Receipt shows a Potential Impact to a species or the applicant chooses to obtain letters directly from the jurisdictional agencies. Under concurrent review, DEP, where feasible, will allow technical review of the permit to occur concurrently with the T&E species consultation with the jurisdictional agency. The applicant must still supply a copy of the PNDI Receipt with its permit application. The PNDI Receipt should also be submitted to the appropriate agency according to directions on the PNDI Receipt. The applicant and the jurisdictional agency will work together to resolve the potential impact(s). See the DEP PNDI policy at <a href="https://conservationexplorer.dcnr.pa.gov/content/resources">https://conservationexplorer.dcnr.pa.gov/content/resources</a>.



#### Project Search ID: PNDI-763897

#### 5. ADDITIONAL INFORMATION

The PNDI environmental review website is a preliminary screening tool. There are often delays in updating species status classifications. Because the proposed status represents the best available information regarding the conservation status of the species, state jurisdictional agency staff give the proposed statuses at least the same consideration as the current legal status. If surveys or further information reveal that a threatened and endangered and/or special concern species and resources exist in your project area, contact the appropriate jurisdictional agency/agencies immediately to identify and resolve any impacts.

For a list of species known to occur in the county where your project is located, please see the species lists by county found on the PA Natural Heritage Program (PNHP) home page (<a href="www.naturalheritage.state.pa.us">www.naturalheritage.state.pa.us</a>). Also note that the PNDI Environmental Review Tool only contains information about species occurrences that have actually been reported to the PNHP.

#### 6. AGENCY CONTACT INFORMATION

## PA Department of Conservation and Natural Resources

Bureau of Forestry, Ecological Services Section 400 Market Street, PO Box 8552 Harrisburg, PA 17105-8552

Email: RA-HeritageReview@pa.gov

#### **PA Fish and Boat Commission**

Name: Katherine M. Laub, E.I.T.

Division of Environmental Services 595 E. Rolling Ridge Dr., Bellefonte, PA 16823

Email: RA-FBPACENOTIFY@pa.gov

#### U.S. Fish and Wildlife Service

Pennsylvania Field Office Endangered Species Section 110 Radnor Rd; Suite 101 State College, PA 16801 Email: IR1 ESPenn@fws.gov

NO Faxes Please

#### **PA Game Commission**

Bureau of Wildlife Management
Division of Environmental Review
2001 Elmerton Avenue, Harrisburg, PA 17110-9797

Email: RA-PGC PNDI@pa.gov

**NO Faxes Please** 

### 7. PROJECT CONTACT INFORMATION

Company/Business Name: The Gateway Engineers, Inc.

Address: 100 McMorris Road	
City, State, Zip: Pittsburgh, PA 15205	125(16, U)) A B( ) ]
Phone:( <u>412</u> ) 921-4030 Fax:( <u>412</u> ) 921-9960	
Email: klaub@gatewayengineers.com	-120 JEAN 35
8. CERTIFICATION I certify that ALL of the project information contained in this receipt (incisize/configuration, project type, answers to questions) is true, accurate location, size or configuration changes, or if the answers to any question	e and complete. In addition, if the project type,
change, I agree to re-do the online environmental review.	<u> </u>
Kathinfail	August 18, 2022
applicant/project proponent signature	date

EXHIBIT L.

**Plot Plan** 

